

## INTUITIVE INTERFACE

No need to read the manuals instructions

Multi-functional devices





T: 01763 241 300 E: sales@improducts.co.uk www.improducts.co.uk

#### **WHY LXNAV?**


Joining marine passion with aviation precision.

15 years of experience in high-performance aircraft navigation systems, variometers and flight recorders.

Integration of the high standard of Aviation into the marine electronics instruments.

A team made up of software & hardware developers constantly striving to design & produce precise and intuitive instruments.





# INTUITIVE. IN EVERY WAY.





#### **CHARTPLOTTERS**

All LXNAV chartplotters are compatible with ePropulsion

#### CONVERTERS

All LXNAV Smart devices are simple to configure with QR code.



#### **GPS SYSTEMS**

#### E350

An unique and smart instrument

- OpenSeaMap chart integrated
- E-motors or Fuel engines
- Smooth scrolling & precise click with its jog-wheel











#### **E-Series**

Multi-talent navigation & engine monitoring instruments.



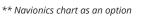
- 5", 7" or 9" touch multi-function displays
- Open Sea Maps integrated.\*\*
- · E-motors or Fuel engines compatible



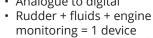








### **SmartEMU** · Analogue to digital



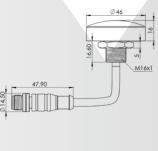




#### **GPS N2K**

· The smallest GPS on the Market - 46 mm.





NEW!

#### **SmartFLC**







Fluids levels converter





#### **SmartSHUNT**

- Know your battery status
- · Built in Wi-Fi
- 100A | 300A | 500A





#### **SmartGPS**

Vessel tracking device with NMFA2000 antenna



- Tracking
- Depth
- Battery status
- Fleet management
- Instant warnings and alerts
- NMEA 2000 data engine monitoring
- · Data Plan No Contract Terms, no monthly subscription.

More info at smartgps.lxnav.com